

Interactive guides on your smartphone
a Themetronix project by Alan Labouseur & Ron Coleman

Alan G. Labouseur - alan@Labouseur.com
March 8, 2012

Our Static Guide



The Big Idea

(was)

A Bit Too Early

(but)

Now is the Time



The Big Idea



The Big Idea

Interactive Guides

- Many Applications
- Theme Park Example

A Bit Too Early

Now is the Time

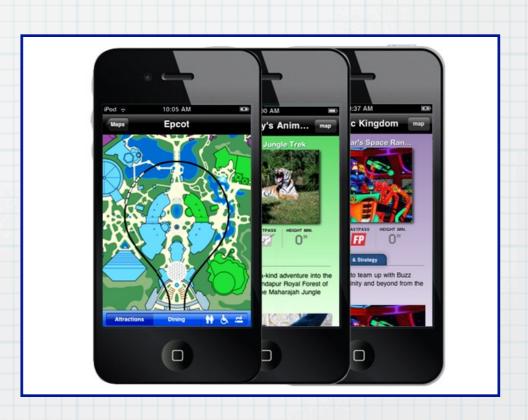


Interactive Guides



- · Runs on a smartphone ...
 - in real-time
 - for navigation
 - · for information.






Many Applications



- Theme Parks
- State and National Parks
- Museums
- Ski Resorts
- Tourist Towns / Nightlife Areas
- Large Shopping Areas





· Consider the paper map.



Universal Studios Florida (USF)





- · Consider the paper map:
 - Widely used at theme parks.
 - Hard to read and navigate with.
 - Poorly detailed.
 - Cannot reflect latest attractions, menus, stores, changes, or real-time events
- Environmentally unfriendly USF estimates
 34 tons annual un-recyclable liter from maps.





- · Consider the smartphone guide:
 - Interactive alternative to paper
 - Easy read and navigate with.
 - Very detailed.
 - Can reflect latest attractions, menus, stores, changes, and real-time events
- Environmentally friendly no physical waste.
 It's "green".





- · Consider the smartphone guide:
 - Knows where you are, and where and when interesting events are.
- Explore Mode shows points of interest (POI) as you move through the park.
- Navigate Mode guides user to specific POI
 - Attractions, events, stores, restaurants, ...
 - Bathrooms! First aid, ATM, lost child area





- Consumer Benefits
 - Get updates about park news, hours, ride wait times, height requirements, fast pass availability, shopping specials, dining opportunities
 - Locate family/group members
 - Alerts about irregularly scheduled events
 - Play in-park games
 - Scavenger hunts, puzzle games, races...






- Corporate Benefits
 - Enables cross-selling and up-selling
 - Increase revenue in same-sized market.
 - It's green, saying
 - "We care about the environment."
 - Family finder says
 - "We care about our customers."



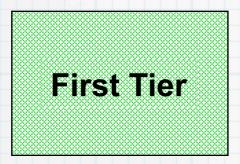


- Corporate Benefits
 - Could be a **branded** means to further connect venues to customers
 - Provides
 - "Wiz" appeal for tech-savvy consumers.
 - Business Intelligence opportunities for management. It's a a data mining goldmine!

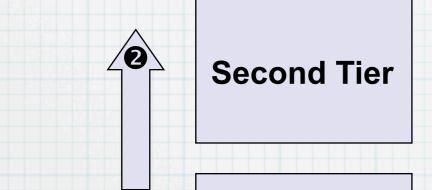




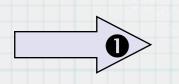
Theme Park Market Segments



> 3 million annual guests (USF, Disney, Six Flags, etc.)




1 - 3 million annual guests (Hershey Park, Dorney Park, etc.)



Third Tier

< 1 million annual guests (Lake Compounce, Canobie Lake, etc.)

- Our first step is to go after the third tier.
 - Little to no competition. Ok to fail early.

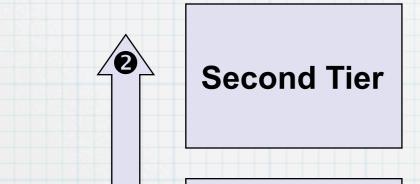




Theme Park Market Segments








10% park visitors




- \$100k / park in 3rd tier
- · B2B (secondary) free app
 - branded / sponsored
 - Revenue depends on deals






- Competition
 - Paper Maps
 - Status-quo, free, good utility/price ratio
 - Other Gadgets
 - Pal Mickey
 - Not in our initial market and not personalized.








- Competition
 - Other Apps by VersaEdge, U-Pinpoint, and TimeStream
 - Validates our idea.
 - Only in first tier market.
 - Strictly consumer.
 - No authoring tools, no enterprise branding, not B2B.





- · There's a lot of opportunity here.
- · So, why aren't we executing on this already?
 - Actually, we started a long time ago....



A Bit Too Early



The Big Idea

A Bit Too Early

- History
- Failure
- Now What?!

Now is the Time

History



- · 2005 "Location-aware mobile guide?"
 - Inspired by a bleeding edge ACM article on Java 2 Micro Edition (J2ME)
- 2006 Ist and 2nd prototypes
 - "Walk" around Marist College
 - "'Navigate" Universal Studios Florida
- 2007 Won Scintilla Research Competition
 - Beat out West Point, Vassar, and Bard.

Failure



- · 2008 3nd prototype: "GioWalker"
 - Authoring software and a device (or two)
 - Provisional patent filed
 - Field trials failed devices unreliable and too complex
- · Bleeding edge wasn't such a great idea.
- · Being early is being wrong.





- · What went wrong? In 2008 ...
 - GPS was rare in phones
 - Required in-park servers
 - Needed carrier access
 - No distribution



Now What?



- What went wrong? In 2008 . . .
 - GPS was rare in phones
 - Required in-park servers
 - Needed carrier access
 - No distribution


Should we quit?

- or
Is failure just a

necessary

precursor to


success?



Now What!



- What went wrong? In 2008 . . .
 - GPS was rare in phones
 - Required in-park servers
 - Needed carrier access
 - No distribution





Now is the Time



The Big Idea

A Bit Too Early

Now is the Time

- Rebirth
- Riding the Curve
- Why GeoWalker
- Investment Opportunity

Rebirth



- · 2009 Reborn as Digital Pathfinder
 - \$50k NEH Grant: "A Digital Pathfinder for Historic Sites"
 - awarded to Ron in July 2009 by the National Endowment for the Humanities
- · It works! It's running at Staatsburgh Estate
 - Watch a demo on YouTube
 - Read the conference paper





- · In 2008 ...
 - GPS was rare in phones
 - Required in-park
 servers
 - Needed carrier
 access
 - No distribution

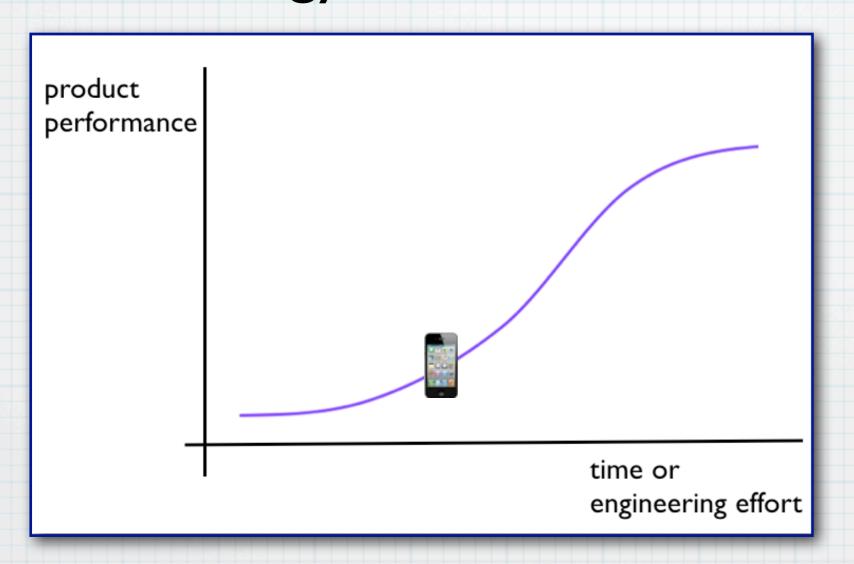
- · Since then ...
 - GPS ubiquitous in smartphones
 - POI data in the cloud
 - IP network, SMS, iMessage
 - App Stores galore



Riding the Curve



- Now is the right time.
- It's no longer bleeding edge, the technology is here.



We're in
 the growth
 part of the
 S-curve.

Why GeoWalker



- No one is executing on what we're proposing.
- Growth potential in upper tiers/venues in parks and other verticals (ski resorts, etc.)
- Both B2B and B2C possibilities
- Significant R&D phases complete
 - Digital Pathfinder
 - GeoAuthor at www.Themetronix.com



Why GeoWalker



- · We're local, and plan to ...
 - open offices locally
 - hire locally (college students, graduates, interns)
 - use local professional services
 - develop a pipeline for future projects.
 - (This is not our only idea.)
- Community and economic development



Why GeoWalker



The Team



Alan Labouseur

Computer Science
BS - Marist College
MS - Pace University
PhD in progress - University at Albany

13+ years small business entrepreneurial experience at 3NF Consulting, Inc. 10+ years teaching CS & IT, Marist College Advisor, HVCFI



Ron Coleman

Computer Science
BS - Polytechnic University
MS - Polytechnic University
PhD - Polytechnic University

20 years research and corporate experience at AT&T, IBM, and CitiGroup 11+ years teaching CS & IT, Marist College Project Director, CCODC

Our Advisors



Robert Gulick

Engineering
BS - US Coast Guard Academy
MS, OE - MIT

Business and Management
MBA - George Mason University

EVP Global Operations, AMA / Senior VP, FINRA / CEO, Intellexis / President and Publisher, Viacom/Prentice-Hall/NYIF




Les Neumann

The Godfather
Innovation Evangelist
Technology Acceleration, Product
Development, Marketing specialist

Serial Entrepreneur Director, iCLEAN / CEO, iCANny Managing Director, HVCFI

The Law Offices of Cappillino & Rothschild LLP



Investment Opportunity



- 2007 Hudson Valley Angel Network
 - Proposed \$500k investment. (No takers.)
 - Mostly for hardware and carrier licenses
- Today
 - Still \$500k for common stock equity
 - Developers (iOS and Web, Android?)
 - Business Development / Brand Strategy
 - Innovation Space

GeoWalker



Interactive guides on your smartphone

by Themetronix - www.Themetronix.com

It's What's Next
in

Consumer Information Consumption and Business-to-Consumer Messaging